

The Darby-Cobbs Watershed Partnership

works to connect residents, businesses, and government as neighbors and stewards of the watershed. The Partnership has been active in developing this vision for the watershed and guiding and supporting subsequent planning activities within the watershed.

The Darby-Cobbs Watershed Partnership members and other organizations that have participated in partnership efforts:

Brother Rousseau Academy

Clean Air Council

Cobbs Creek Community Environmental

Education Center

Cobbs Creek Golf Course

Cobbs Creek Recreation Center

Cobbs Creek West Community Association

Colwyn Borough

Darby Borough

Darby Creek Valley Association

Delaware County Anglers

Delaware County Concerned Citizens

for Environmental Change

Delaware County Conservation District

Delaware County Environmental Network

Delaware County Intermediate Unit

Delaware County Planning Department

Delaware Valley Earth Force

Delaware Valley Regional Planning Commission

Delco Anglers

Department of Conservation and

Recreation's Southeast Regional Office

East Lansdowne Borough

Fairmount Park Commission

Friends of Cobbs Creek - Southside

Friends Central Middle School

Greater Lansdowne Civic Association

Haddington-Cobbs Creek CDC

Haverford Township

Haverford Township Environmental

Advisory Council

Lansdowne Borough

Lansdowne Borough Environmental Committee

Lansdowne Tree Advisory Board

Lower Merion Conservancy

Lower Merion Township

Planning and Design:

WRT

CDM

Lower Merion Township Environmental

Advisory Council

Men of Cobbs Creek

Merion East Golf Course

Millbourne Borough

Montgomery County Conservation District

Morris Park Restoration Association

Narberth Borough

Natural Resource Conservation Service

Northeast Treatment Center

Office of Congressman Joe Sestak (PA-7)

Operation Weed and Seed of Upper Darby

Township

Overbrook Farms Club

PA Cleanways

Partnership CDC

Pennsylvania Department of Environmental

Protection

Pennsylvania Environmental Council

Pennsylvania Horticultural Society

Pennsylvania Resources Council

Philadelphia Water Department

Radnor Conservancy

Royal Gardens Association

Saint Joseph's University

Senior Environmental Corps

SEPTA

Streetz to Creeks, LLC

University of Pennsylvania

Upper Darby School District

Upper Darby Township

Upper Darby Weed and Seed

Ursinus College

Vision Quest

The Wagner Free Institute of Science

Wissahickon Friends Central School

Yeadon Borough

Cobbs Creek has the potential to be one of the major connective fibers of our region,

providing miles of needed trail links, connecting neighborhoods and amenities, and conveying and cleaning our waters before they reach the Delaware River. This vision has long been held by many who manage, live and play along "the Cobbs" and who over the past decade have collaborated to build this vision.

In 1997, funding from the William Penn Foundation allowed Fairmount Park to create a restoration master plan for the Cobbs and to more actively coordinate volunteer and partner activities. During the same period, the Philadelphia Water Department initiated the Darby-Cobbs Watershed Partnership, a consortium of proactive environmental stakeholders focused on achieving ecological and quality-of-life improvements in the watershed. Since then, Fairmount

Park, the Philadelphia Water Department, and their partners have worked to further connect public and private stakeholders to the watershed through planning actions, improvements, and extensive volunteer activities.

Over 20,000 volunteers are engaged in the management and improvement of the Darby-Cobbs watershed, for a total of almost 50,000 hours! Volunteerism continues to grow, as neighbors and groups come to realize the significance and potential of the creek and its lands. Public funders from the state and federal government such as DCNR and EPA continue to offer support. Knowledgeable partners such as the Pennsylvania Environmental Council continue to assist with watershed coordination. Now, ten years after the beginning of significant watershed planning, incipient ideas for Cobbs are being transformed by community participation into an enduring civic vision.

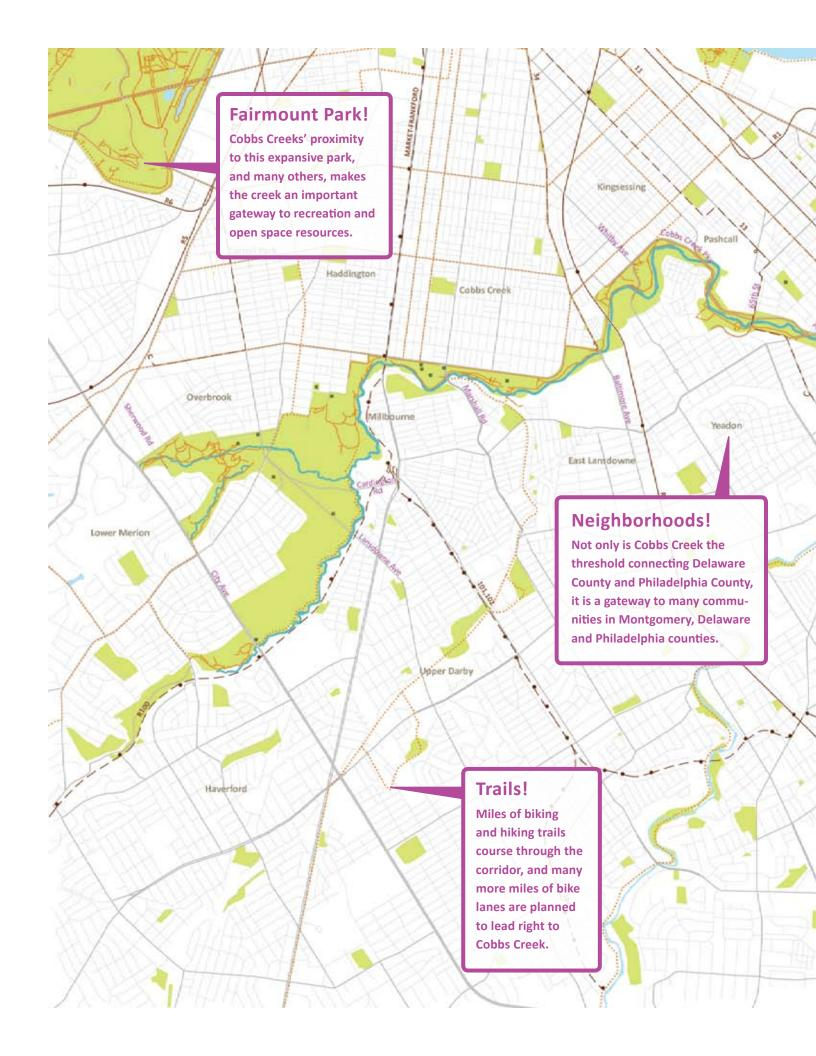
Much has been achieved by the watershed partners and volunteers over the past 10 years to make this vision real:

- A creek restoration and sewer relocation project near Marshall Road;
- 216 acres of restoration, including
 1186 shrubs and 4017 trees planted

- (21 total acres); 9.5 acres of invasive plants removal; 2.4 acres of meadow creation; and 5 acres of stormwater management including wetland creation and stream restoration;
- Development of the Cobbs Creek
 Community Environmental Education
 Center; and
- Publicly vetted planning for upcoming trails and restoration projects.

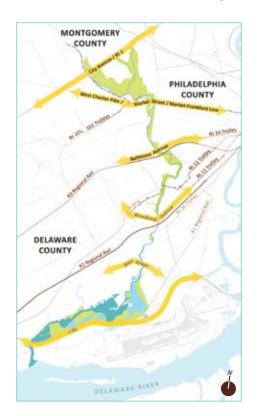
The extensive parkland surrounding Cobbs Creek is public, presenting the opportunity for significant enhancement and public use, but also significant need for maintenance and event planning. The varied terrain and quality of the creek corridor keep people from experiencing or understanding the place in its entirety. It is understood as a composite of places. Its greatest potential can be realized only when it is appreciated as an integrated whole.

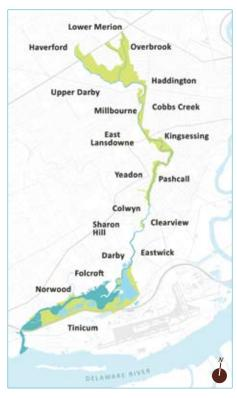
This vision statement brings together the many proposed improvements for Cobbs Creek by varied stakeholders, supporting the holistic approach Fairmount Park and the Philadelphia Water Department and their partners have long advocated.





Cobbs Creek: A Gateway to Many Places and to Cleaner Water







A Gateway Across Regions

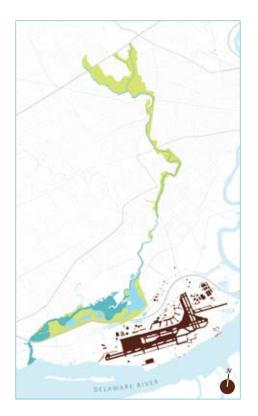
Cobbs Creek is the border between Philadelphia and Delaware Counties. The northern edge of Indian Creek at City Line Avenue defines the boundary between Montgomery and Philadelphia Counties. Although political borders can sometimes be abstract, Cobbs Creek plays a very real role as the gateway to communities on a regional scale.

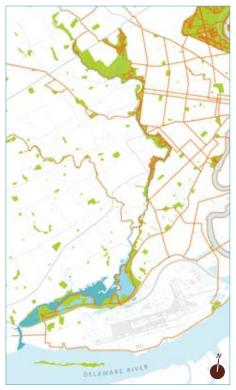
A Gateway to Communities

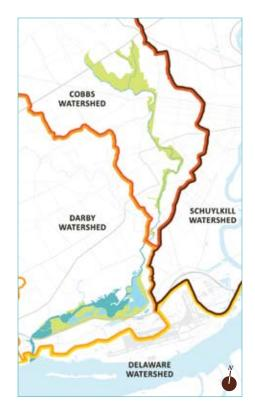
Cobbs Creek is the thread that unites diverse communities along and across its banks. Through roads, rail and the creek, these communities are stiched together.

A Gateway to Resources

Talk about proximity to cultural and natural resources: parks, including Fairmount Park and a plethora of neighborhood parks; the historic Blue Bell Tavern; the John Heinz National Wildlife Refuge at Tinicum; the Schuylkill and Delaware Rivers — among many others!







An Aerial Gateway

Viewed from an airplane, Cobbs
Creek is a distinctive green ribbon,
a connective environment that
gracefully frames the approach to
Philadelphia's International Airport.
It provides a lush counterpoint to
the nearby industrial lands of the
Schuylkill and Delaware Rivers,
enhancing the entry to our region.

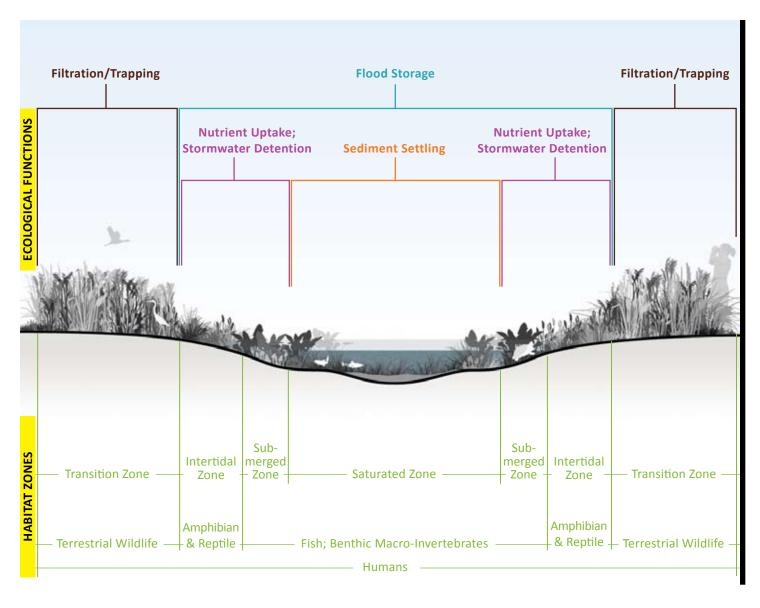
A Gateway to Recreation

The Cobbs Creek corridor provides essential connective tissue to a network of great and varied recreational opportunities. It raises a series of resources, like golf courses, miles of trails, neighborhood parks, a stable, and acres of open water to kayak in, into a distinctive destination.

A Gateway to Cleaner Water

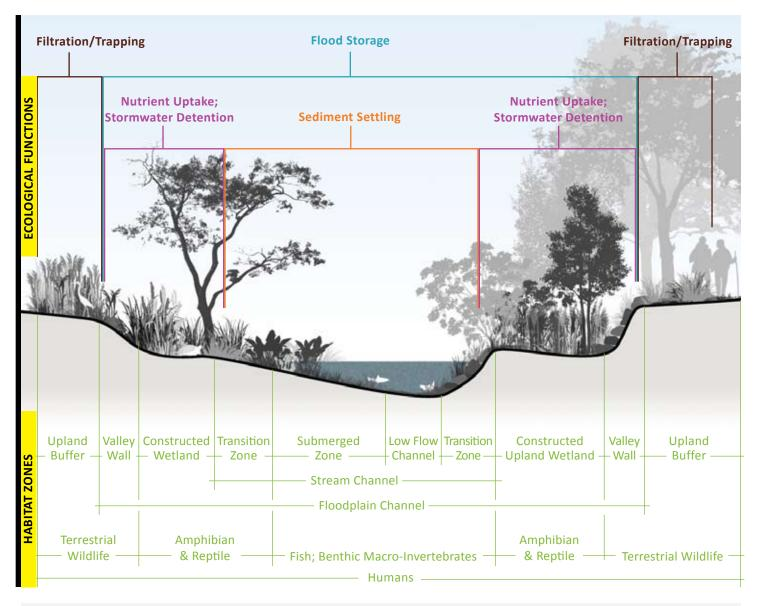
Like all of our few remaining creeks, the Cobbs Creek corridor offers us the opportunity to help steady the environmental imbalances caused by urban development. Restoring the natural environment along the stream corridor can improve water quality, habitats and environmental education opportunities.

A typical WETLAND performs these kinds of ecological functions...





...but an enhanced STREAM CORRIDOR can perform the same functions, too.

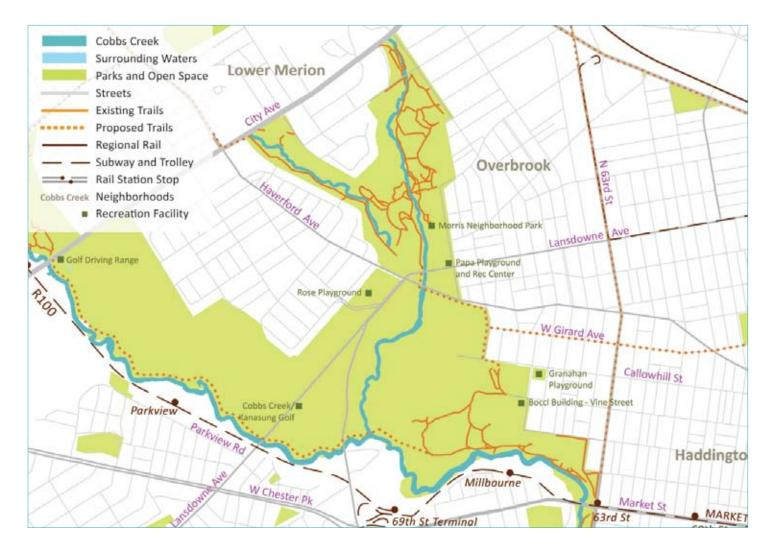


The same physical, chemical, and ecological functions can be performed in a riparian corridor, but their spatial organization differs. In a riparian corridor, wetland functions may be more **spread out**, instead of layering over one another. Instead of cycling within a wetland, the functions may be understood as **spiraling** within the entire riparian corridor, with different ecological functions predominating in different areas.





Indian Creek Reach



The Indian Creek reach of Cobbs Creek represents the convergence of a remarkable number of signature places and recreation opportunities. It also offers some of the most dramatic opportunities for environmental enhancements anywhere in the the city. With 69th Street Terminal at its base, City Line Avenue defining its northern edge and the major streets of Haverford, Lansdowne, and

Girard Avenues converging at its center, the site enjoys a remarkable degree of access. Surrounded by Lower Merion, Overbrook and Upper Darby, this reach could be a major community magnet, drawing support and stewardship from all edges.

In its current condition, this reach offers limited positive recreation and environmental education assets. The site does, however, offer a remarkable framework for enhancements. The potential palette of environmental enhancements include stream daylighting at the intersection of the west and east branches of Indian Creek; wetland creation in large, suitable sites; wetland restoration in several locations; and stream channel redefinition and plantings.







The Indian Creek reach offers a remarkable framework for environmental restoration. **Above:** With stream daylighting, the east and west branches of Indian Creek may be brought together near this point. **Middle row:** This reach includes neighborhood parks, playgrounds, and trails. **Below:** This site in the upper reach is one of several opportunities for creation of large wetlands.







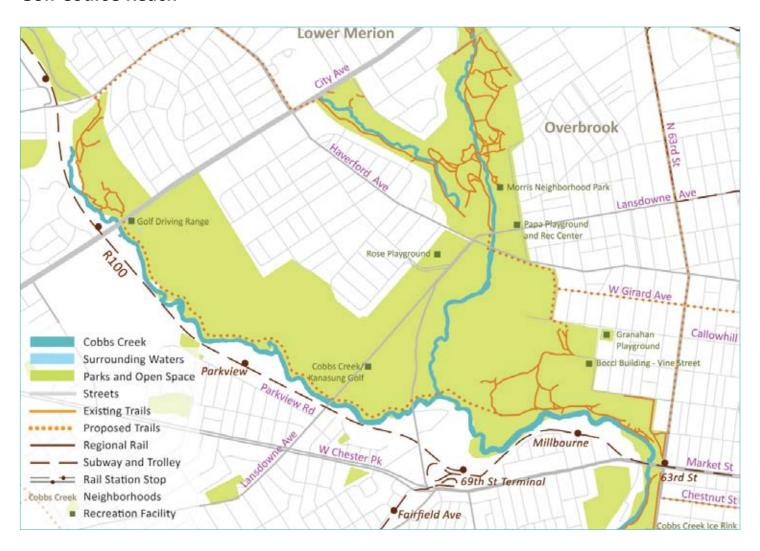
existing conditions

Stream corridor improvements in the Indian Creek reach:

- 1.4 acres of wetland enhancement
- **0.5** acre of wetland creation
- 2.0 acres of stream daylighting



Golf Course Reach



Bordered by the R100 high speed line, with 69th Street Terminal near its base and City
Line Avenue near its northern edge, the Golf
Course reach is extremely well-connected
by transit and roads. The thriving, compact
neighborhoods of Parkview and Lower
Merion border it and Overbrook neighborhood
is close by. Currently, a lack of trails along
this reach inhibits pedestrian connectivity

between these neighborhoods and to the larger park network. Still, the reach's extensive public golfing facilities draw visitors from within and beyond the area.

In the Golf Course Reach, a pastoral setting and gently sloping banks frame Cobbs Creek. But typical golf course land management practices and application of fertilizers and other chemicals can threaten water quality

and promote the spread of invasive vegetation. With stream bank enhancements, in-channel modifications, increased buffers and removal of invasive plants, this reach of the creek could become a true asset that brings many ecological benefits. With trail development, this reach could also provide tremendous educational and recreational benefits.









Top left: Cloaked by invasives, the stretch near the golf driving range is a hidden jewel.

Top right: The City Line Avenue bridge offers a glimpse into the potential and current problems. Above: The City Line Avenue driving range is a low-key, verdant place to spend an afternoon. Below: Managing stormwater from upstream and providing cleaner water will require the creation of more areas for water storage and infiltration.



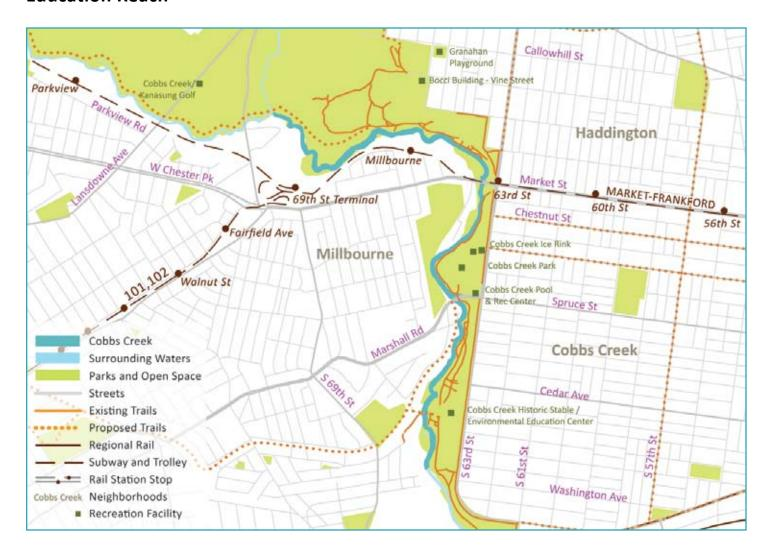
Stream corridor improvements in the Golf Course reach:

- 1.23 acres of wetland enhancement
- 5.66 acres of wetland creation
- 2.43 acres of streambank restoration
- **4.65 acres** of in-channel streambank restoration
- 1.30 acres of additional tree canopy cover
- 1.71 acres of stormwater detention basins
- **0.19 acre** of naturalized stormwater discharge
- **1.42 acres** of new floodplain storage
- **0.15** acre of improved accessibility using trails



A vision of Cobbs Creek, looking north toward the golf driving range.

Recreation and Education Reach



The Recreation and Education Reach of Cobbs
Creek beautifully demonstrates that even narrow corridor segments can provide a plethora
of environmental benefits and community
amenities. The reach begins at the Cobbs
Creek confluence with Indian Creek and ends
where it meets Naylor's Run. It is framed by
the Cobbs Creek and Millbourne neighborhoods and includes a large range of facilities:
an ice skating rink, a pool, a recreation center,

and the jewel of the corridor, the Cobbs Creek
Environmental Education Center.

The Cobbs Creek Environmental Education
Center site's pastoral setting, historic bridge
and buildings make it one of the most scenic
places in the city. Its beautifully restored
wetland and creek segment provide a model
for high performing environmental enhancements. The Philadelphia Water Department
has demonstrated through its work at the

Center site that riparian corridor environmental enhancements can be ecologically high functioning and sustainable. There is still more work needed to bring the rest of this reach up to the standard set by the Cobbs Creek Environmental Education Center segment. Served by the Market-Frankford line, among other public transit routes, this reach is well positioned to become an important destination for education and recreation.



The Recreation and Education Reach provides many opportunities for environmental education and for recreation. Above: A dam blocks fish passage in the upper portion of the reach. Middle: Children enjoying free playtime by exploring the Cobbs near the Cobbs Creek Environmental Education Center. Right: A view toward the Cobbs Creek Environmental Education Center building. Bottom: A successful enhancement project that provides a range of environmental and recreational benefits.







Proposed stream corridor improvements in the Recreation and Education reach:

5.62 acres of wetland enhancement
14.41 acres of wetland creation
5.22 acres of streambank restoration
11.46 acres of in-channel streambank restoration
0.76 acre of additional tree canopy cover
2.60 acres of stormwater detention basins
0.84 acre of naturalized stormwater discharge
2.20 acres of new floodplain storage
2.64 acres of dam removal / new fish passages
0.28 acre of improved accessibility using trails

Stream corridor improvements are already at work in Cobbs Creek!



Years of streambank erosion led to exposure of a sewer pipe within Cobbs Creek near Marshall Road. This type of situation often occurs in streams receiving urban runoff and requires action to prevent damage to the pipe and to stabilize and restore the stream embankment.

In the fall of 2000, the Philadelphia Water Department (PWD) was awarded a PA Department of Conservation and Natural Resources Growing Greener Grant of \$150,000 for natural channel restoration and habitat creation in this section of creek. PWD provided additional matching funds and the Marshall Road project has become a model of stream restoration, demonstrating the ecological, recreational and aesthetic value of stream improvement projects.

Design: Biohabitats, Inc.

Construction: Buckley & Company, Inc.







900 linear feet of streambank restoration

\$51,000 for clearing and grubbing

170 feet of sewer rehabilitation

3412 cubic yards of excavation

2975 square yards of water course and erosion protection

\$11,000 for invasive species management

4 vanes (artificial structures used to direct flows in a stream)

625 cubic yards of constructed riffle

1060 tons of boulder bank stabilization

366 trees planted

277 shrubs planted

492 linear feet of live branch layering

4391 square yards of native seeding and mulching

\$768,737.80 total cost



History, Parks and Parkway Reach

The History, Parks and Parkway Reach truly imparts a feeling for the pace and setting of past periods. The gentle meanders of the verdant Cobbs Creek Parkway border the east side of the corridor; historic Woodland Avenue brings a visitor to the historic Blue Bell Tavern, the scene of a lethal Revolutionary War skirmish. Mt. Moriah Cemetery, built in the mid -19th Century within the "rural ideal" type, speaks of pastoral landscape style and ambitions of the time. These, and other, threads of the past come together in an area that faces contemporary environmental challenges and opportunities.

Significant opportunities for stream enhancements twine throughout this entire reach. Reconfigured banks can bring wetlands, stormwater storage, revitalized buffers and new trails. The dam near the Blue Bell Tavern currently prevents fish passage but with slight modification could allow for migration. Enhancements to the creek and creek landscape would re-frame the significant assets already in place in this reach, providing a new setting for the historic jewels. This combination of improved environmental, recreational and cultural assets would well serve the city and the densely developed adjacent neighborhoods of East Landsdowne, Yeadon, Kingsessing and Pashcall.



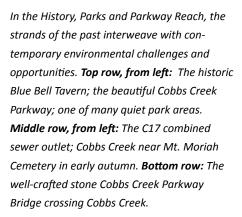





















Stream corridor improvements in the History, Parks and Parkland reach:

2.81 acres of wetland enhancement
10.20 acres of wetland creation
4.93 acres of streambank restoration
22.62 acres of in-channel streambank restoration

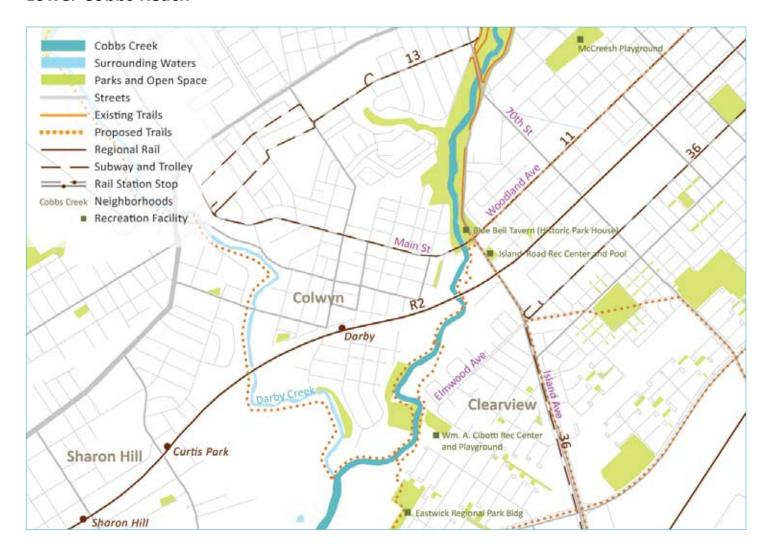
1.83 acres of additional tree canopy cover

4.98 acres of new floodplain storage2.64 acres of dam removal/ new fish passages1.10 acres of improved accessibility using trails

3.53 acres of stormwater detention basins2.74 acres of naturalized stormwater discharge



Lower Cobbs Reach



The Lower Cobbs Reach flows through the Colwyn and Clearview neighborhoods, ending at the confluence with Darby Creek. For a short and somewhat narrow reach, it offers green respites, great views and wonderful opportunities for environmental enhancement. Walking from the top of the reach to its end, a visitor would see the historic Blue Bell Tavern, the R2 line, the pastoral views of

Saturn Park and the meeting of the the Darby and Cobbs Creeks. In its current state, one would also see stretches of bank erosion, invasive plants and limited tree buffers.

A wide range of improvements such as stream bank restoration, in-channel modifications and buffer enhancements could transform the functioning of this reach and the experiences it provides.



The Lower Cobbs Reach brings its adjacent neighborhoods in close contact with pastoral views and strolls. Top: The Lower Cobbs with the Woodland Dam in the background. The photo-simulation on the following page addresses waterway restoration proposals for this area. Lower right: The Greensward of Saturn Park, near the confluence of Darby Creek, behind an Eastwick neighborhood. Lower left: Bank erosion and invasive plants near where Cobbs Creek meets Darby Creek. Middle left: One of the quiet Eastwick neighborhood streets.







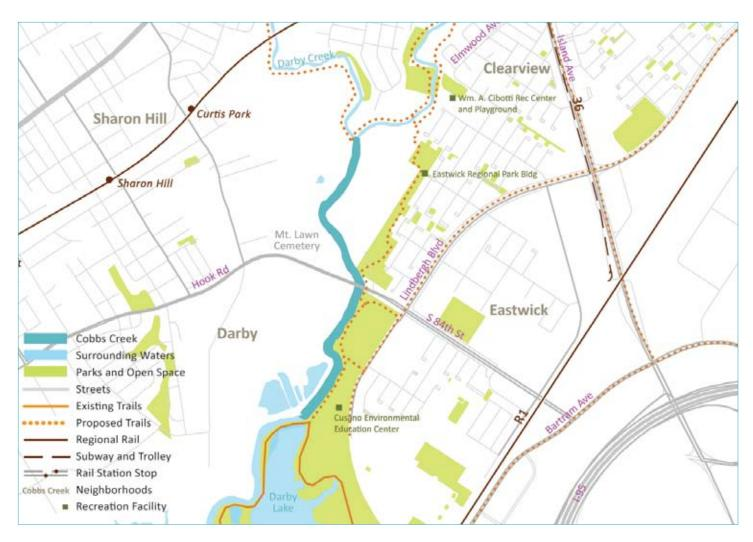




A vision of Cobbs Creek looking toward Woodland Avenue Dam, illustrating a new fish ladder that would promote fish passage.



Darby Reach



The neighborhoods bordering this reach,
Sharon Hill, Darby, Clearview and Eastwick,
know well the contrasts of their landscape.
On one side of the Darby Reach are acres of
"tank farm", or oil tanks, and light industrial
uses. On other side is the entry to The John
Heinz National Wildlife Refuge at Tinium and
the Cusano Environmental Education Center,
and well-tended neighborhoods.

The presence of major circulation infrastructure including Interstate 95, two regional rail lines, trolley and even the airport, brings great opportunity to this area. But land use conflicts have tended to constrict those opportunities. With these conflicts and without a robust open space network to orient toward, some of the neighborhoods have developed frayed edges.

Currently, this reach is not a priority area for environmental restoration because of limited public ownership ouside of the wildlife refuge. With future land use changes, though, this reach will be well positioned for improvements.



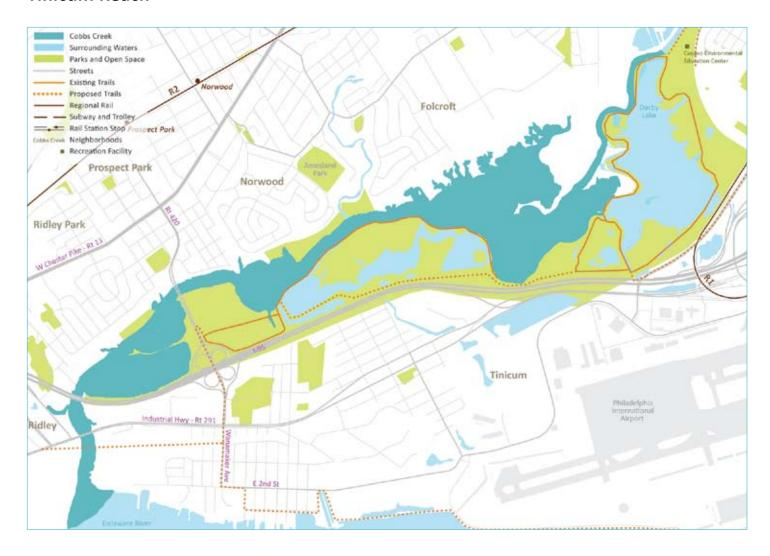
The Darby reach is defined by a diverse blend of land uses. Below left: The western banks of the Darby Reach are characterized by uses such as petroleum storage and warehousing, in addition to established neighborhoods within Darby (left). Opposite these banks is the Cusano Environmental Education Center (below right) whose mission is to "demonstrate within an urban setting, the importance of the natural world to the human quality of life and inspire visitors to become responsible stewards of the environment."







Tinicum Reach



The first time visitor to the Tinicum Reach is almost always astounded by its vast and beautiful landscape. 1,200 acres of the site represent the largest freshwater tidal wetland in Pennsylvania - and yet, they are only a fraction of the original 6,000 acres of wetland. These wetlands perform amazing work but can cleanse only a portion of the Cobbs and Draby Creek waters that flow past them.

The pollutants those creek waters bring impact the health of plants and animals within the Tinicum Reach, the Delaware and even further. Managing our stormwater within the upper reaches of the Cobbs can bring positive benefits far beyond their boundaries.

With Fairmount Park to the north and the wildlife refuge at its base, with its prominent location within a multimodal circulation network - and someday, with much needed

environmental enhancements - Cobbs Creek has the potential to become one of the region's most important riparian corridors. Its restoration could bring enormous benefits in ecological function, recreation, civic identity and quality of life.









The quality of water flowing from the Cobbs, past the Tinicum Reach, has impacts on the health of the marsh's plants and animals.

Seen here are photos taken at John Heinz
National Wildlife Refuge at Tinicum.

Cobbs Creek Corridor Enhancements By Reach

Reach:

Length:

Compiled as of November 13, 2008

- 1 NOTE: The Indian Creek reach is not part of the "Main Stem" study area as designated by the PWD's February 2008 report. The values shown for Indian Creek in the above table are not included in the "Summary of Enhancements" shown at far right.
- 2 Project area, in acres.
- 3 Functional value of improvement, in acres.

STANDARD RIPARIAN CORRIDOR RESTORATION ACTIONS

Wetland enhancement

Wetland creation

Streambank restoration

In-channel stream restoration (below streambank)

Addition of tree canopy cover

Stormwater detention basin

Stream daylighting

Naturalize stormwater discharge

Create floodplain storage

Dam removal / create fish passageway

Improve accessibility using trail system

Total Functional Value:

Environmental restoration and improvement projects in the Cobbs Creek corridor might include new and restored wetlands, in-stream and streambank restoration projects, stormwater detention basins, stream daylighting, naturalizing stormwater discharge and increasing floodplain storage, and improving fish habitat and passage.

If these varied projects are to be used as mitigation for lost tidal wetlands or open water, the environmental values they restore must be determined using a functional value analysis. The area of wetlands lost or created (usually expressed in acres) is often used as the standard measure for determining

wetland and waterway impacts, and to determine the required mitigation for wetlands and other aquatic resources. The measurement of area impacted or restored has been used in the past because functional assessment methods often have not been developed or calibrated for an area. This area-based comparison method, however, limits the types of projects that can be used to mitigate lost wetlands. Functional assessments are among the best tools available to characterize impact and compensation values, and open up a whole new range of mitigation projects to consider.

In order to assign values to the many possible

restoration projects in the Cobbs corridor, and to help permitting authorities decide on the value of restoration and improvement actions, those actions must be organized around the environmental functions that each can provide.

Wetland or stream restoration functions and the values offered through mitigation can be categorized into hydrologic and physical, biological, habitat, and social groups. Each category has one or more measurable criteria that describe the value of the mitigation project. By determining how a wetland functions and the value it provides to the environment, and how those lost wetland

Indian Creek ¹		Golf Course		Recreation and Education		History, Parks and Parkland		Lower Cobbs, Darby, Tinicum
AREA ² VALUE ³		AREA ² VALUE ³		AREA ² VALUE ³		AREA ² VALUE ³		
AKEA	VALUE	AKEA	VALUE	AREA	VALUE	AKEA	VALUE	
1.40	3.12	1.23	2.39	5.62	8.85	2.81	6.22	Functional evaluation for the Lower Cobbs,
0.50	1.52	5.66	22.64	14.41	57.64	10.20	40.80	Darby and Tinicum reaches are currently under analysis.
0.00	0.00	2.43	3.95	5.22	8.14	4.93	8.20	
0.00	0.00	4.65	7.26	11.46	15.49	22.62	36.23	
0.00	0.00	1.30	1.02	0.76	0.56	1.83	1.38	
0.00	0.00	1.71	3.72	2.60	5.57	3.53	7.16	
2.00	5.63	0.00	0.00	0.00	0.00	0.00	0.00	
0.00	0.00	0.19	0.48	0.84	2.01	2.74	6.75	
0.00	0.00	1.42	3.12	2.20	4.71	4.98	10.31	
0.00	0.00	0.00	0.00	2.73	1.66	2.64	1.32	
0.00	0.00	0.15	0.04	0.28	0.08	1.10	0.31	
	10.27		44.62		104.71		118.68	

and open water functions can be replaced in an urban environment, compensatory mitigation requirements can be identified. Not only does this approach consider lost and restored functions and values, but it also considers the need to enhance valuable functions that may be scarce in the watershed. This functional value system was used to estimate the restoration value, or score, shown in the above table.

The goal of this riparian corridor restoration plan for Cobbs Creek is to illustrate the extensive benefit to the City's environment, its neighborhoods, its fish and wildlife, parks and recreation areas, and the health of our

residents that would result from restoration of Cobbs Creek. Impacts to the Cobbs waterway, its water quality, and its wildlife are attendant to a long history of urbanization. This preliminary analysis illustrates the tremendous improvement in the quality of the City's natural environment and quality of life that can be achieved through a comprehensive restoration of the Cobbs Creek waterway.

Summary of Enhancements

TOTAL CREEK LENGTH IN STUDY AREA*

7.24 MILES

TOTAL PROJECT AREA IN STUDY AREA*

122.24 ACRES

TOTAL FUNCTIONAL VALUE IN STUDY AREA*

268.01 ACRES

*THE CURRENT STUDY AREA INCLUDES THE GOLF COURSE, RECREATION AND EDUCATION, AND HISTORY, PARKS AND PARKLAND REACHES.

Related Documents, Related Programs, and Additional Resources

Related Documents

- An Act 167 Stormwater Management Plan was completed for the Darby-Cobbs Watershed in 2004 under the leadership of the Delaware County Planning Department's Environmental Planning section. "The Pennsylvania General Assembly enacted Act 167 of 1978, the Pennsylvania Storm Water Management Act. This Act, which is the 'sister' legislation to Act 166, the Floodplain Management Act, recognizes the interrelationship between land development, accelerated runoff, and floodplain management. While Act 166 requires municipalities to regulate development in the floodplain, Act 167 requires municipalities to implement a stormwater management ordinance limiting stormwater runoff from new development." http://www.co.delaware.pa.us/planning/ environmental/act167.html
- is an initiative that is already underway to create a 1.2-mile recreational trail and green corridor. It will link Bartram's Garden and the Schuylkill River with southwest Philadelphia and Delaware County communities, multiple regional trail networks, and existing recreational facilities along 58th Street and Lindbergh Boulevard. Upon completion, it will be possible to bike, jog, blade, or walk from Center City to Delaware County, or loop around Southwest Philadelphia.

 Pennsylvania Environmental Council

www.pecpa.org

(and Philadelphia Streets Department)

The Cobbs Creek Connector Trail
 Feasibility Study proposes a trail segment

- in Southwest Philadelphia that would follow the riparian border of the Darby and Cobbs Creeks for about 1.25 miles, connecting existing bicycle and pedestrian trails within the John Heinz National Wildlife Refuge to Cobbs Creek Park at 70th Street, where an existing bike trail continues north. A trail connection along Cobbs Creek would provide access to open space within the stream corridor, while connecting neighborhoods, historic sites, regional trail systems, and schools, businesses and employment centers. The study was submitted to the Clean Air Council in March of 2007. Campbell Thomas & Co. Architects www.campbellthomas.com
- The Cobbs Creek Integrated Watershed Management Plan was created in 2004 by the Philadelphia Water Department and the Darby-Cobbs Watershed Partnership to present "a logical and affordable pathway to restore and protect the beneficial and designated uses of the waters of the Cobbs Creek basin.... The plan recommends appropriate remedial measures, provides a financial commitment to initiate the implementation of the plan, and seeks to provide the impetus for stakeholders of the Darby basin to follow suit." The plan aims to meet regulatory requirements that municipalities are facing, like Stormwater Phase II permitting, Act 167 Stormwater Management Planning, and Combined Sewer Overflow Permitting. The report is available on the Philadelphia Water Department's Office of Watersheds website via a link at the bottom of their home page, under the header "Watershed Planning". http://www.phillyriverinfo.org/ Watersheds/Darby-Cobbs.aspx

- The Darby Creek Watershed Conservation
 Plan was completed in 2005 by the Darby
 Creek Valley Association. The summary
 includes their top ten recommendations to
 conserve the Darby Creek Watershed, and is
 available at:
 www.dcnr.state.pa.us/brc/rivers/
 - www.dcnr.state.pa.us/brc/rivers/
 riversconservation/registry/DarbyCreek.pdf.
 Visit the DCVA website to learn about how
 this nonprofit organization is dedicated to
 the protection and enhancement of the
 Darby Creek watershed.
 www.dcva.org
- The East Coast Greenway Pennsylvania
 Alignment Alternatives Study "investigates six alternative alignments for the Pennsylvania portion of the East Coast Greenway (ECG) from Bartram's Gardens on the west bank of the Schuylkill River in West Philadelphia to the mouth of Darby Creek in Delaware County."

 Pennsylvania Environmental Council (PEC) www.pecpa.org/eastcoastgreenway, and www.greenway.org
- The Fairmount Park Natural Lands
 Restoration Master Plan was created from
 1998-2001 by Fairmount Park and several
 local organizations to develop environmental restoration goals, assess park conditions, identify restoration sites, and recommend restoration activities within the Fairmount
 Park System. The three-volume Master
 Plans contain recommended restoration activities for 452 high-priority sites in the seven watershed and estuary parks, including Cobbs Creek Park.
 Fairmount Park Commission

Fairmount Park Commission www.fairmountpark.org/Environment.asp

- The Urban Streams in the Darby-Cobbs Watershed pamphlet offers a brief yet comprehensive overview of the challenges the Cobbs creek watershed faces, and general recommendations for remedying the health of the watershed, including stormwater management, and restoring and reconnecting with the watershed's floodplain. U.S. Army Corps of Engineers Philadelphia District www.nap.usace.army.mil/Projects/ rsm/watershed.html
- The Department of Environmental Protection has created a Watershed Restoration Action Strategy (WRAS) for the Darby, Crum, Ridley, Chester and Cobbs Creeks Watersheds, known as Subbasin 03G. The Action Strategy identifies major sources of impairment in Cobbs Creek as habitat alterations, siltation, urban runoff, and municipal point sources. It identifies the highest restoration needs as the restoration of riparian buffers, streambank stabilization, and stormwater runoff controls. www.dep.state.pa.us/dep/deputate/ watermgt/wc/Subjects/WSNoteBks/ WRAS-03G.htm

Related Programs

• Visit the website of the Center for Watershed Protection to learn more about watersheds and their importance to water resources. A multitude of documents and resources regarding watersheds, riparian corridors, stream repair, stormwater management and watershed forestry are available for viewing and download here. www.cwp.org

• The mission of Cobbs Creek Community **Environmental Education Center** is to preserve the quality of life for residents in the Cobbs Creek area by educating and informing people about issues affecting their environment.

http://cobbscreekcenter.org

- Visit the website of Delaware County **Planning Department's Environmental** Planning section. They encourage sustainable development practices that "preserve the County's critical natural resources and unique environmental character." They develop plans and offer technical support and assistance to municipalities pursuing environmental protection efforts and recommend improvements. www.co.delaware.pa.us/planning/ environmental/watershedmanagement.html
- The Delaware County Conservation District evaluates problems, implements programs, and advocates for effective solutions dealing with natural resource protection and conservation.

http://www.delcocd.org

• The Delaware Valley Regional Planning Commission (DVRPC) is dedicated to uniting the region's elected officials, planning professionals and the public with a common vision of improving transportation, promoting smart growth, protecting the environment and enhancing the economy. DVRPC most recently awarded \$83,000 to the Pennsylvania Environmental Council (PEC) for final design elements for 58th Street Connector Greenway, connecting Schuylkill River with Cobbs Creek. Details on this project are shown at left, under "Related Documents".

- Visit the Keystone Stream Team website to read their guidelines on Natural Stream Channel Design (NSCD), and find links to other stream- and watershed-related information. The Keystone Stream Team is a diverse assemblage of members, including watershed groups, technical consultants, and state and federal agencies, and is funded by the Pennsylvania Department of Environmental Protection. http://www.keystonestreamteam.org
- The Watershed Information Center (WIC), a web-based library of Philadelphia watershed-related information by the Office of Watersheds, provides information on Philadelphia's seven watersheds and strives to be the "central location for the collection and dissemination of Southeastern Pennsylvania watershed-related information." The site also offers information on its various programs, like ecosystem monitoring and watershed planning, and links to information on combined sewer overflows. www.phillyriverinfo.org/

Additional Resources

- Visit Fairmount Park Commission's Cobbs Creek Park web page for a brief history on the park, links to area attraction information and for an interactive map. www.fairmountpark.org/CobbsCreekPark.asp
- Real-time water quality data is available from USGS Gauging Stations within the Darby-Cobbs watershed. http://pa.water.usgs.gov/pwd/
- For general background information on Cobbs Creek, visit its Wikipedia entry.

Cobbs Creek: A Gateway to Many Places and to Cleaner Water

February 2009